



Province of the
EASTERN CAPE
EDUCATION

INTERMEDIATE PHASE

GRADE 6

NOVEMBER 2014

SOCIAL SCIENCES (GEOGRAPHY)

MARKS: 40

TIME: 1 hour

Ensure that learners get a 30 minute break between papers.

This question paper consists of 10 pages.

INSTRUCTIONS

1. Answer ALL the questions.
2. Read and study carefully all the sources that accompany the paper.
3. Number your questions exactly the same way as on the question paper.
4. Do not mix up your answers to questions.

SECTION A

QUESTION 1

Study the map (See ANNEXURE A) and answer the questions that follow.

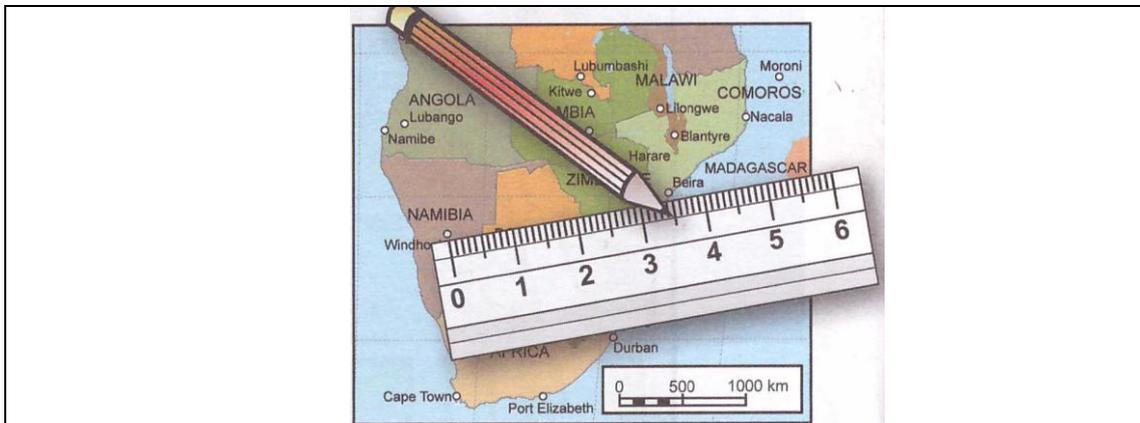
1.1 Give the latitude and the longitude of each of the following cities:

1.1.1 Hong Kong (1)

1.1.2 Hamburg (1)

1.1.3 San Francisco (1)

1.2 How to measure the distances on maps:



Look at the map above and answer the questions that follow.

1.2.1 What is the map distance between Windhoek and Beira? (1)

1.2.2 What is the real distance (distance on the ground) between Windhoek and Beira? Show your calculations. (3)

1.3 Choose the correct letter (A-C) to complete the statement.

1.3.1 The world's longest river is the ...

- A Nile river.
- B Amazon river.
- C Orange river. (1)

1.3.2 The smallest ocean is the ...

- A Atlantic Ocean.
- B Pacific Ocean.
- C Indian Ocean. (1)

1.3.3 Which of the three cities is the largest?

- A Shanghai, China –13,9 million people
- B Karachi, Pakistan – 13 million people
- C Mumbai, India –13,8 million people

(1)
[10]

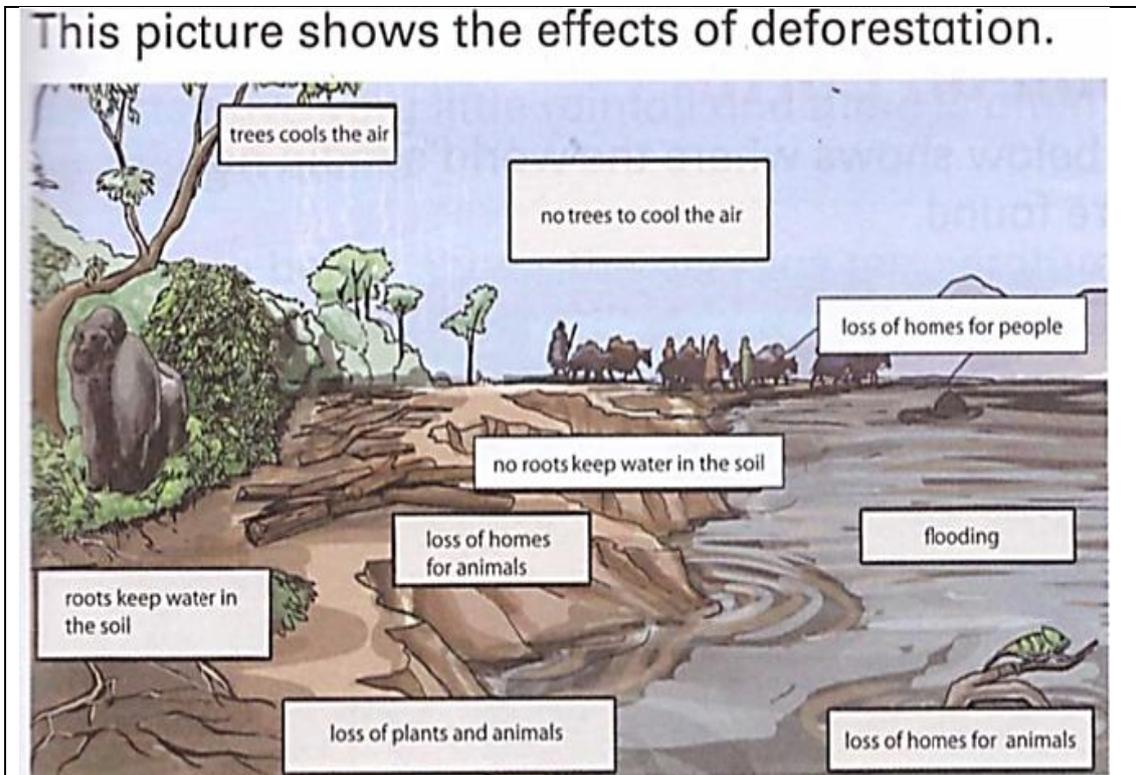
ANNEXURE A



SECTION B

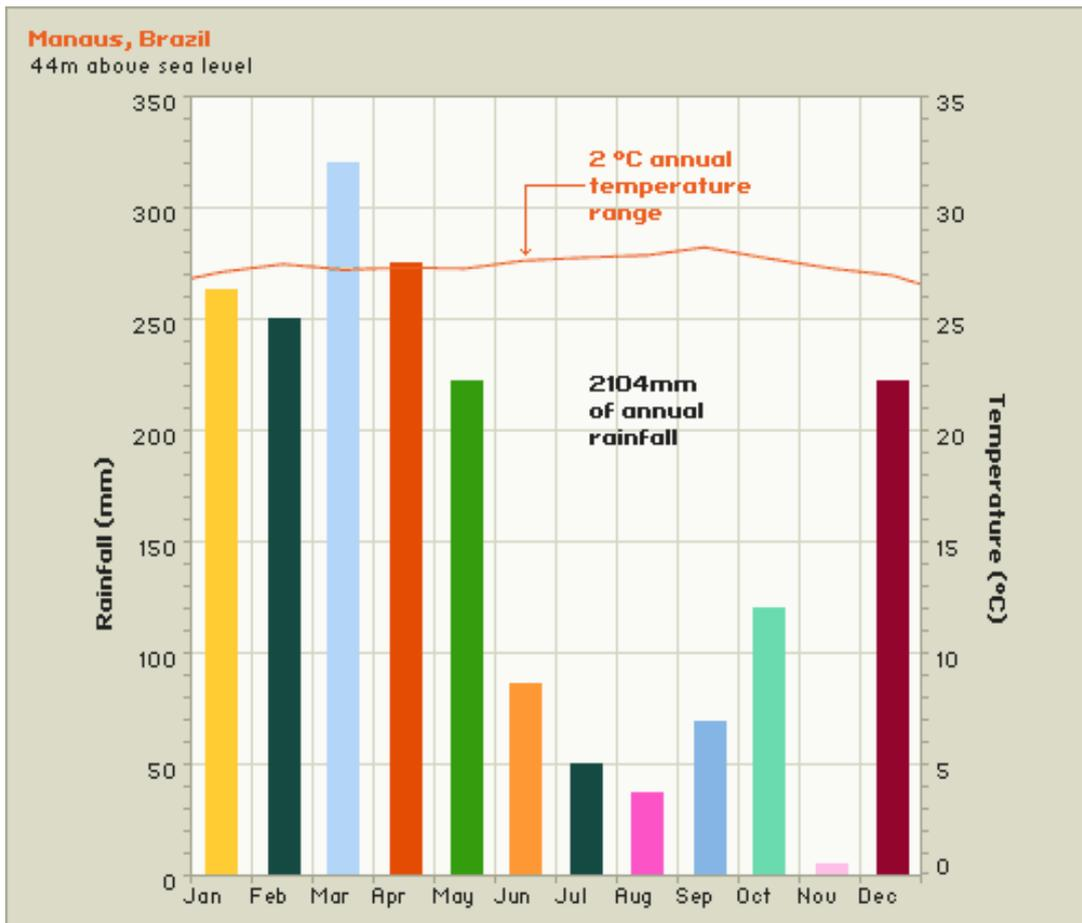
QUESTION 2

2.1 DEFORESTATION



- 2.1.1 Why do people log trees in Gabon? (1)
- 2.1.2 Name TWO other things which people do that cause deforestation. (2 x 1) (2)
- 2.1.3 Explain TWO effects of deforestation. (2 x 1) (2)

2.2 Look at this rainfall and temperature graph for the city of Manaus.

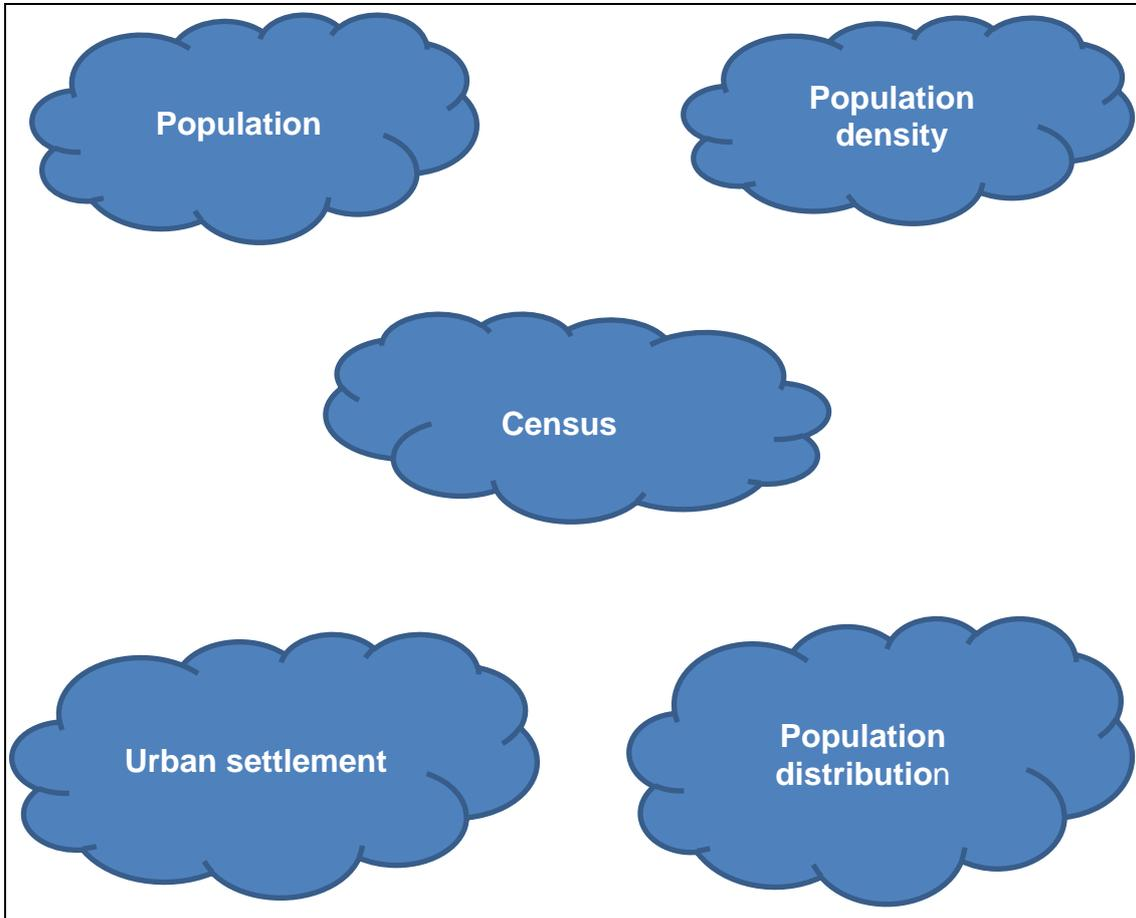


- 2.2.1 How much rainfall does Manaus get for the year? (1)
- 2.2.2 Does the climate of Manaus describe a hot desert, a coniferous forest or a tropical rainforest forest? Why do you say so? (2)
- 2.2.3 Which month has the highest rainfall? (1)
- 2.2.4 Which month has the lowest rainfall? (1)

[10]

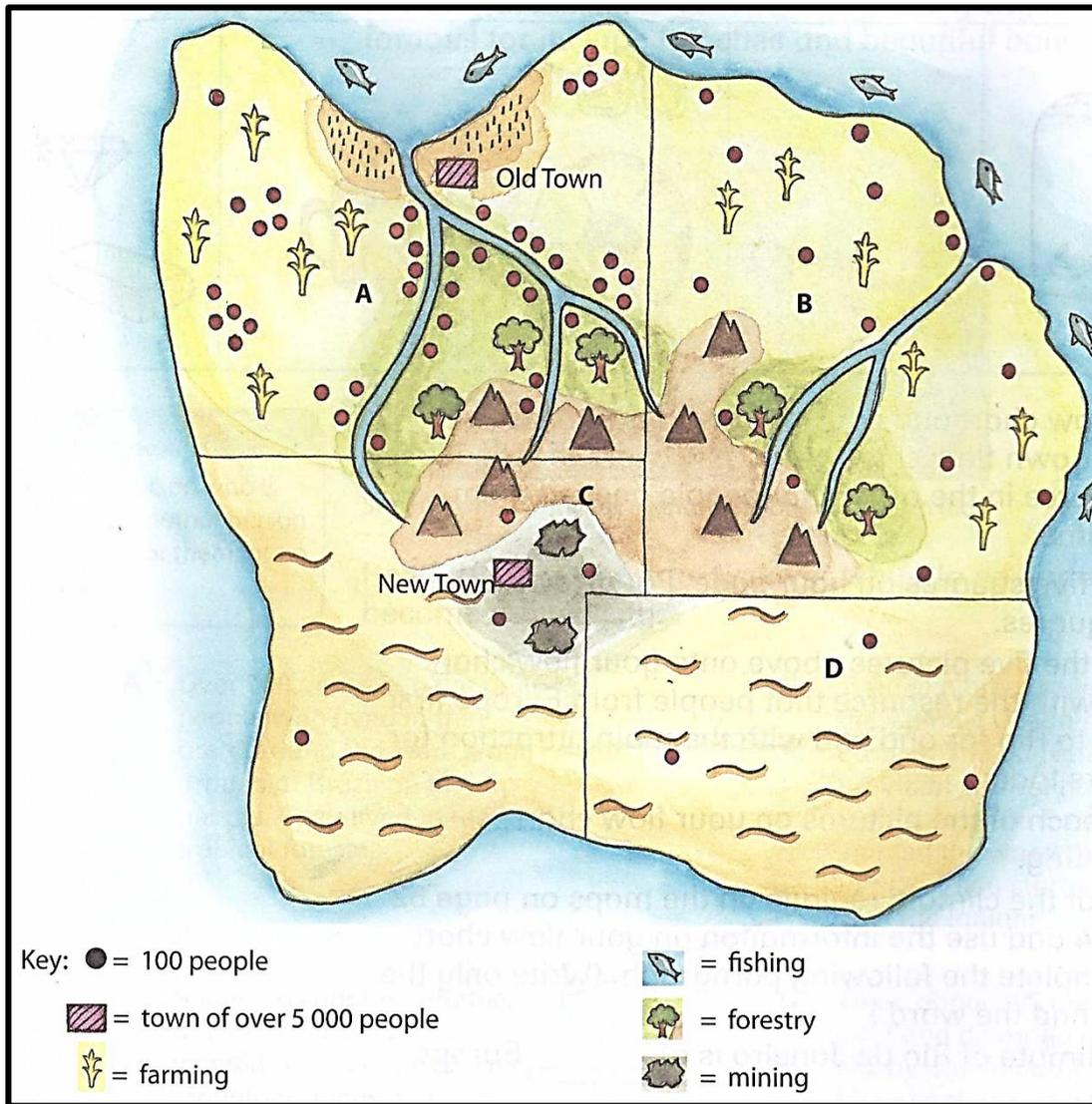
SECTION C**QUESTION 3**

3.1 Use words in the list to complete the sentences below.



- 3.1.1 ... tells you where people live. (1)
- 3.1.2 ... tells you how many people there are in a certain area. (1)
- 3.1.3 A population ... is the counting of all people in a country. (1)
- 3.1.4 The ... is the total number of people who live in an area. (1)
- 3.1.5 Areas or towns where most people work in factories, offices and services. (1)


3.2 Use the picture of an island to answer the questions that follow.



Green Island has four districts: **A**, **B**, **C** and **D**:

- 3.2.1 What does a single dot on the map show? (1)
- 3.2.2 How many people live in district **C**? (1)
- 3.2.3 Which district has the highest population density? (1)
- 3.2.4 Which district has the most even population distribution? (1)
- 3.2.5 Explain why people choose to live in district **B** rather than in district **D**. (3)
- 3.2.6 Give TWO natural features that explain the Old Town's position on the island. (2)
- 3.2.7 Why do you think New Town developed? (1)

3.3 Why people live where they do?



Look at the picture above and write a paragraph which explains the reasons why people move from rural areas to urban areas.

(5)
[20]

TOTAL: 40

